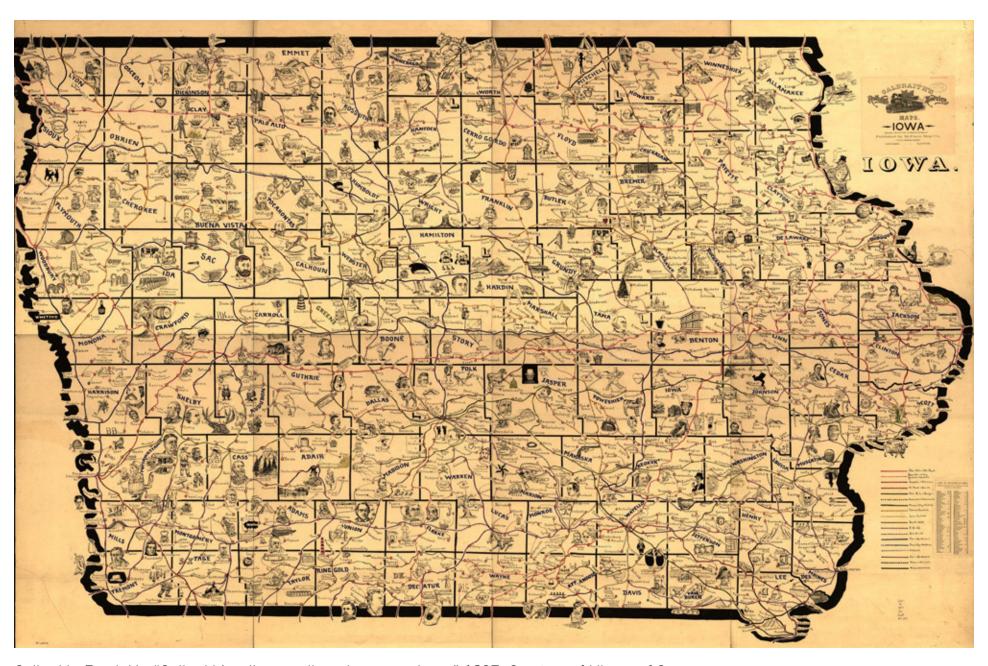
Galbraith Railway Mail Service Map of Iowa, 1897



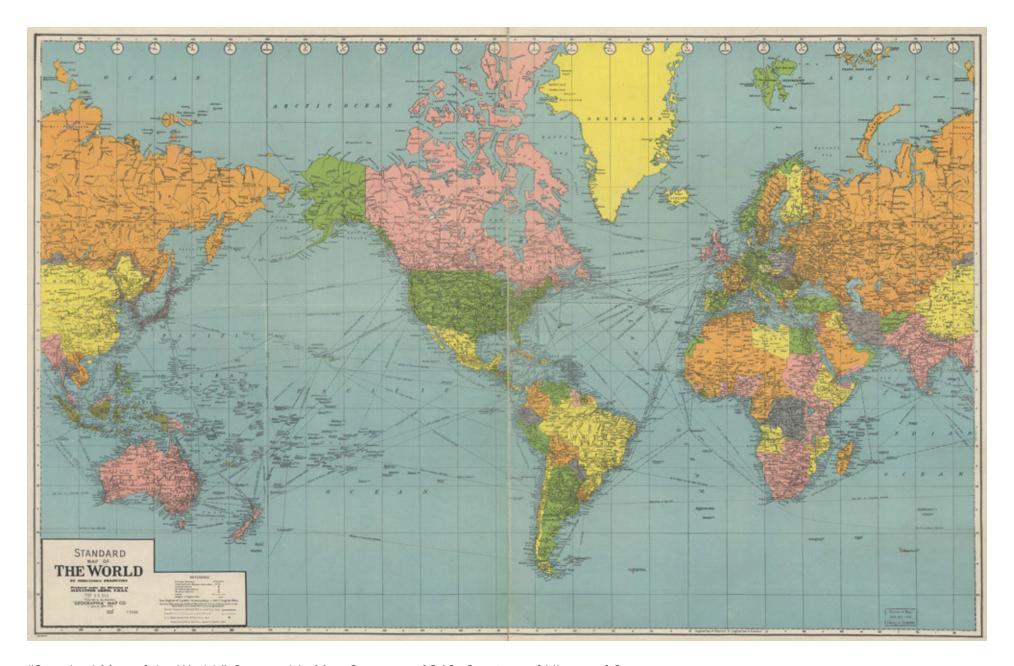
Galbraith, Frank H., "Galbraith's railway mail service maps, Iowa," 1897. Courtesy of Library of Congress

Dissected Map of the United States, 1900



[&]quot;Dissected Map of the United States," McLoughlin Bros., Inc., 1900. Courtesy of Library of Congress

Standard Map of the World, 1942



"Standard Map of the World," Geographia Map Company, 1942. Courtesy of Library of Congress

Merchants of the Sahara Desert in North Africa, between 1880 and 1923



"North Africa. Merchants of the Sahara Desert," between 1880 and 1923. Courtesy of Library of Congress

Workers Cutting Bananas from Trees in Costa Rica, between 1910 and 1920



"Costa Rica - workers cutting bananas from trees," between 1910 and 1920. Courtesy of Library of Congress

Farmland in Monona, Iowa, May 1940



Vachon, John, "Western Iowa farm land. Monona County, Iowa," May 1940. Courtesy of Library of Congress

Gowers' Land Agency, 1855

Sylvester, Harrison & Brother, Publishers of the Iowa Capital Reporter, Iowa City, Iowa, Terms \$1,50 per annum in advance.

JAMES H. GOWER

JAS. OTIS GOWER. IOWA CITY, IOWA.

《是是是既任的 LAND AGENCY.

IOWA CITY, IOWA.

CHARLES W. GOWER,

GREENVILLE.

MAINE.

Sewall

Gower,

Attorney

at

and La

Land Agent,

Webster county, I

Fort

JAMES H. GOWER, the senior partner of our firm, has been for ten years engaged in selecting, purchasing, and selling lands in Iowa, and has proved it to be a very lucrative business, and as far as he has been advised, no person for whom he has transacted business, has failed to realize large profits from the investment.

He will continue the business of selecting, purchasing and selling lands, and locating land warrants on commission, or will take a share of the profits for compensation; thereby becoming personally interested in the location or purchase, and get no compensation unless the investment results in a profit. He proposes this to remove all doubt in the minds of strangers, that he will give to the business his personal attention.

" 160 " " " 15 00 " 820 " " " " 20 00

In every case specie funds or land warrants must be furnished to me at Iowa City. Drafts or checks on all good banks in the eastern cities, are usually worth about their par value in specie; but to provide against contingencies if a party desire a quarter section, or 160 acres of land, we would recommend him to forward a check for \$220 00 if a party desire a quarter section, or 160 acres of land, we would recommend him to forward a cheek for \$220 00 which would pay for the land; \$200 00; commission, \$15 00; also one dollar for a plat of the township in which the land is situated; and still leave \$4 00 for contingencies, which, if not required, could be applied to the payment of taxes on the land. Parties forwarding land warrants for location, must be particular that the transfers are strictly in conformity with the instructions from the General Land Office, (forms for which are hereto appended,) as any discrepancies in the forms, or in spelling the names, will endanger the successful location of the warrant. It will be recollected that the fee for locating 40 acre warrants, is \$1 00 each; \$0 acres, \$2 00; 160 acres \$4 00; which must be paid into the office. Parties sending warrants for locations, had better send with each 40 acre warrant \$8 00; 80 acre warrant \$13 00; 160 acre warrant \$20 00; which will pay commission, office fee and one dollar to meet contingencies. Parties wishing locations or purchases made and have the expenses dependent upon the profits of the investment, need make no provision for payment of commission but for fees only. I repeat now what I said in the commencement, that this is a rare chance—a sure thing!!! There is no place on earth like Iowa, and persons unacquainted with her advantages and prospects, little realize the opportunity now presented for profitable investthe commencement, that this is a lare chance—a sure thing!!! There is no place on earth like lowa, and persons unacquainted with her advantages and prospects, little realize the opportunity now presented for profitable investment and for securing valuable lands. Parties sending warrants by mail must be particular to preserve a record of the No. of the warrant, under what act of Congress issued, to whom issued and when issued, so that in the event of loss, new warrants can be obtained. Great care must be observed in giving the name of the Post Office, county and State. The receipt of warrants or money will be acknowledged by the next return mail, and the locations or purchase made and reported in the shortest possible time. If at any time any party for whom I purchase lands or locate land warrants, should prefer to have their money back with ten per cent interest per annum for the time it will have been employed, I will within 30 days after receiving such notice, pay said amount and interest, upon receiving a title to said land. I will also sell warrants at the best market rates, and remit proceeds promptly, in draft, on J. Thompson, Banker No. 2, Wall street, N. Y. I desire parties to feel assured that there is no risk in engaging in this business to any extent they may desire.

Persons receiving this circular, especially Cashiers of Banks, will confer a favor by calling to it the attention of all who wish to operate in Iowa lands, either with land warrants or money. We have now for sale 20,000 acres of very choice lands, selected many years ago, and situated in the oldest and best settlements in the state. Terms easy.

REFERENCES:

GEO. W. McCleary, Secretary of State, Iowa City, Iowa. Sylvester, Harrison & Beo. Pub. Iowa Capital Reporter. Anson Hart, Register State Land Office, "

JOHN CLARK, Register, Grovernment Land Office,

G, Folson, Receiver, Government Land Office, Cook, Sargent, & Downer, Bankers, Iowa City, Culbertson & Reno, "

" (Messys, S. B. Chittenden, Bro. & Co., New York City, Messys, Blanchard, Converse & Co., Boston, Mass.

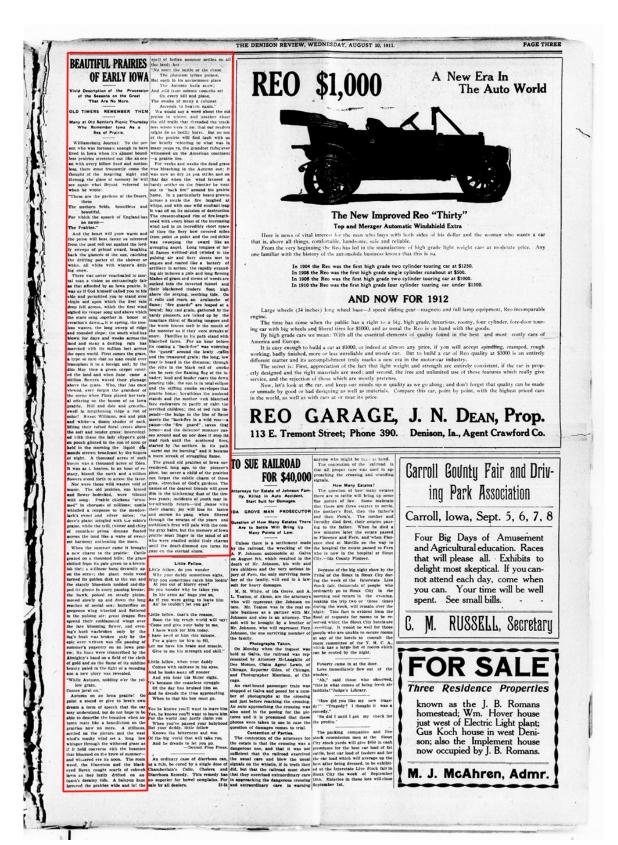
Messrs. Land, BROTHER & Co., Philadelphia, Pa.

JOHN A. REBLING, Esq. Civle Engineer, Trenton, N. J. Gen. Leslie Combs, President of Lex. & Dan. R. R. Ky

Iowa Capital Reporter Power Press.

James H. Gower & Co., Merchants and Land Agents, Iowa City, Iowa.

"Beautiful Prairies of Early Iowa" Newspaper Article, August 30, 1911



Freshly Plowed Land in Greene County, Iowa, April 1940



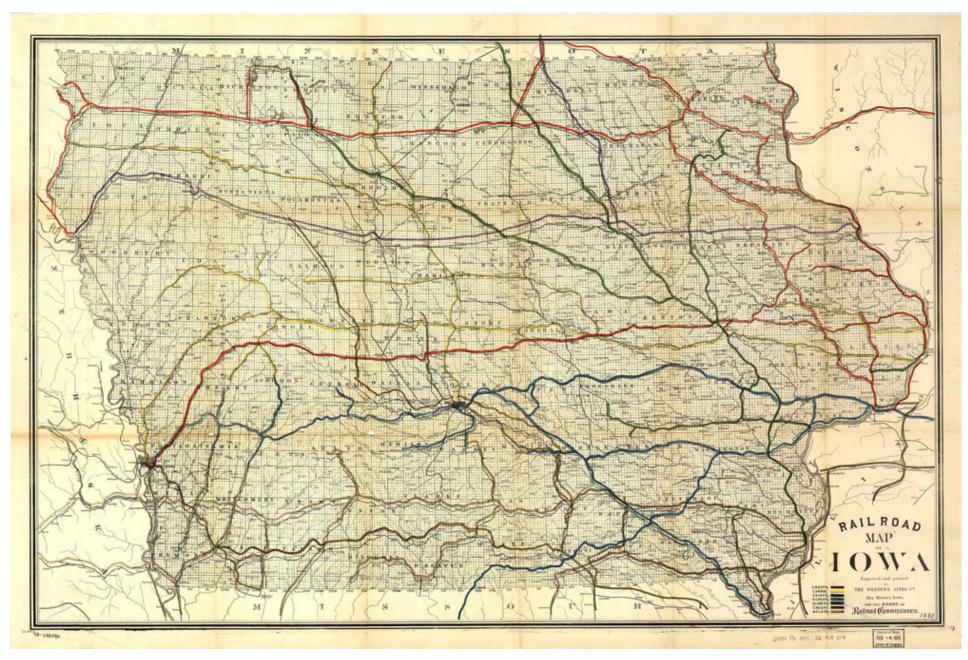
Vachon, John, "Fresh plowed land, Greene County, Iowa," April 1940. Courtesy of Library of Congress

Bird's-Eye View of Iowa City in Johnson County, Iowa, 1868




Ruger, A., "Bird's eye view of Iowa City, Johnson Co., Iowa," Chicago Lithographing Co., 1868. Courtesy of Library of Congress

Railroad Map of Iowa, 1881



"Railroad map of Iowa, 1881," Iowa Board of Railroad Commissioners, Western Litho Co., 1881. Courtesy of Library of Congress

Highway next to Farm Land in Grundy County, Iowa, April 1940



Vachon, John, "Highway through fertile land of Grundy County, Iowa," April 1940. Courtesy of Library of Congress

Railroad Map of the American Midwest, 1858



Colton, G. Woolworth and Rufus Blanchard, "Indiana, Illinois, Missouri & Iowa with parts of adjoining states," 1858. Courtesy of Library of Congress

"National Parks of the Midwest," 1968

the midwest Among the mountains and plains of the Midwest, where great rivers wind their way to the Ministiple, Is some of the most speciated prehinds of America. Envrywhere massive delicacy of the Gateway Arch in St. Louis to the green made and an accordance of Vellowatous, one approach of the green made and an accordance of Vellowatous, one protect the land's integrip—to penserve its heritage, its measurement of the protect her land's integrip—to preserve its heritage, its measurement of the land's integrip—to preserve its heritage, its measurement of the land's integrip—to preserve its heritage, its measurement of the land's integrip—to preserve its heritage, its measurement of the land's integrip—to preserve its heritage, its measurement of the land's integrit of the land's land of the land of t

administration

The National Parks of the Midwest are administered by the National Park Service, U.S. Department of the Interior. And the Company of the Company of the Company of the address is listed showshere in this looker. Interpretive and informational folders for the individual parks may be obtained by willing directly to the park or to the Super-dendance of the Company of the Company of the Company Washington, D.C. 20402.

The Department of the Interior—the Nation's principal of the Company of the Company of the Company of the that our expendible resources are conserved, that our that our expendible resources contribute to the progress member of the University on some and the format and prosperty of the University now over all the format





midwest interstate tours: major highways and nearby parks, routes, and cities.

Interstate 94 west.
Minnesolu Birmarck, North Dakota
Birmarck, North Dakota
Thaodore Rosewelt N. M. P., N. Dak., Medora, N.
Dak. (South Unit); U.S. 85 North (North Unit).
Fort Union Trading Post N. H. S., N. Dak., U.S. 85
North, U.S. 2 West.

Internate 98 West
Les Cross, Wilconstin
Les Cross, Wilconstin
Flippostone N. M. Minn, U.S. 75 North,
Sious Falls, South Daloise
Bestlanch N. M., S. Dak, S. 140 South,
Rajad City, South Daloise
Rajad City, South Daloise
Les Chart N. M., S. Dak, U.S. 16 South,
Wind Care N. P., S. Dak, U.S. 16 South, U.S. 385
South, South.
Devils Tower N. M., Wyo., U.S. 14 North, St. 24
North.
North.
Sheridan, Wyonning
Bighorn Canyon N. R. A., Mont., U.S. 14A West or
St. 313 South.

Custer Battlefield N. M., Mont., Crow Agency. Mont.
Billings, Montane
Yellowstone N. P., Wyo., U.S. 89 South.

Butte, Montana Big Hole N. B., Moest., U.S. 10A West, St. 274 South, St. 43 West. Spokane, Washington

Interestate 40 West Daversport, Iowa Lowa City, Iowa Lowa City, Iowa Hash City, Iowa Hash City, Iowa Hash City, Iowa Lowa City, Iowa Locola, Nebwata Locola, Nebwata Homestead N. M. of America, Nob., U.S. 77 South, U.S. 136 West, I.S. Nob., U.S. 50 North. Chinney Rock N. H. S., Nob., U.S. 26 North or Int. 23 North, U.S. 26 East, N. H. S. Wyo, U.S. 26 North or Int. Chyenne, Byoning

Difference V. Proming Rock Springs, Wyoming Flaming Gorge R. A., Colo., St. 530 South. Salt Lake City, Utah

Interstate 70 West St. Louis, Missouri Jefferson National Expan

Pt. Larned N. H. S., Kan., U.S. 281 South, U.S. 156

West.

Bent's Old Fort N. H. S., Colo., St. 71 South, U.S.

50 East.

Denver. Colorado

North.

Grand Junction, Colorado
Colorado N. M., Colo., Grand Junction, Colo.
Black Caryon of the Gunnison N.M., Colo., U.S.
50 South, St. 347 North.

Curecanti R. A., Colo., U.S. 50 South.

lateristate 4- South, St. Louit, Mintouri Ozark National Scenic Riverways, Mo., St. 68 South, St. 19 South, U.S. 60 East. Springfield, Mintouri Wilson's Creek N. B. P., Mo., U.S. 60 South at

169-2816



"Opening of the Midwest" Mural in Cedar Rapids, Iowa, 2011



Highsmith, Carol, "Mural "Opening of the Midwest," by Robert Francis White at Federal Building & U.S. Courthouse, Cedar Rapids, Iowa," 2011. Courtesy of Library of Congress